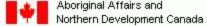
Reserve General Abstract Report

Selected Criteria:

Reserve: ZOHT 5

Printed on: 2016/03/15 03:53 pm UNCLASSIFIED

Reserve: 07227 - ZO	HT 5		
_	Columbia/BRITISH COLUMBIA		
	- Lower Nicola		
MINUTES OF DECISIO	N		
Instrument Date:	1878/09/10	Term:	
Registration Number:	134026	Effective Date:	
Registration Date:	1991/05/27 10:43:25AM	Expiry Date:	
OCPC/MO Number:		Purpose:	
Land Affected:			
Grantor(s):	JOINT RESERVE COMMISSION		
Grantee(s):	695 Lower Nicola		
Remarks:	ALLOTS RESERVE PG 88		
SURRENDER			
Instrument Date:	1894/05/03	Term:	
Registration Number:	3116-81	Effective Date:	1899/05/16
Registration Date:	1970/12/17 12:00:00AM	Expiry Date:	
OCPC/MO Number:		Purpose:	
		Area:	160.000 Acres
Land Affected:	AT FOOT OF NICOLA LAKE ON LEFT BANK OF NICOLA LAKE		
Grantor(s):	695 - Lower Nicola		
Grantee(s):	CROWN CANADA		
Remarks:	ACCEPTING OCPC REG #X16808 EXCHANGE OF LANDS		



Reserve: 07227 - ZOHT 5

Printed on: 2016/03/15 03:53 pm

INDIAN LANDS REGISTRY SYSTEM

Reserve General Abstract Report

Selected Criteria:

Reserve: ZOHT 5

Printed on: 2016/03/15 03:53 pm UNCLASSIFIED

	Columbia/BRITISH COLUMBIA - Lower Nicola			
	- Lower Nicola			
ОСРС				
Instrument Date:	1899/05/16	Term:		
Registration Number:	X16808	Effective Date:		
Registration Date:	1973/07/25 12:00:00AM	Expiry Date:		
OCPC/MO Number:	PC #927	Purpose:		
		Area:	160.000 Acres	
Land Affected:	1) S32 & 33 T93 2) LOT 716	5 T94		
	CROWN CANADA			
Grantee(s):	CROWN BRITISH COLUMBIA			
	PC#927 1)ACCEPTS SURRENDER#3116-81 IN EXCHANGE FOR LAND IN 2			
MINUTES OF DECISION				
Instrument Date:	1914/08/14	Term:		
Registration Number:	112954	Effective Date:		
Registration Date:	1987/07/20 12:00:00AM	Expiry Date:		
OCPC/MO Number:		Purpose:		
		Area:	160.000 Acres	
Land Affected:	KAMLOOPS DIST IN S36 T94 AKA LOT 716 GRP 1 YALE DIST			
Grantor(s):	ROYAL COMMISSION			
Grantee(s):	695 Lower Nicola			
Remarks:	CONFIRMS RESERVE SEE UNSIGNED MINUTES DTD 10SEP1878			

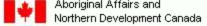
Reserve General Abstract Report

Selected Criteria:

Reserve: ZOHT 5

Printed on: 2016/03/15 03:53 pm UNCLASSIFIED

Reserve: 07227 - ZOHT 5 Region/Province: British Columbia/BRITISH COLUMBIA 695 - Lower Nicola **PROV OC** Instrument Date: 1923/07/26 Term: Registration Number: 92925 Effective Date: Registration Date: 1984/02/20 12:00:00AM Expiry Date: OCPC/MO Number: Purpose: Land Affected: KAMLOOPS DIST IN S36 T94 AKA LOT 716 GRP 1 YALE DIST Grantor(s): CROWN BRITISH COLUMBIA Remarks: OC #911 CONFIRMS & ACCEPTS MINUTES OF DECISION REG #112954 OCPC Instrument Date: 1924/07/19 Term: Registration Number: 12073 Effective Date: Registration Date: | 1969/08/11 | 12:00:00AM Expiry Date: OCPC/MO Number: PC #1265 Purpose: Land Affected: KAMLOOPS DIST IN S36 T94 AKA LOT 716 GRP 1 YALE DIST Grantor(s): CROWN CANADA Remarks: PC #1265 CONFIRMS RESERVE



Reserve General Abstract Report

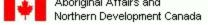
Selected Criteria:

Reserve: ZOHT 5

Printed on: 2016/03/15 03:53 pm	UNCLASSIFIED
Reserve: 07227 - ZOHT 5	

Region/Province: British Columbia/BRITISH COLUMBIA 695 - Lower Nicola **PROV OC** Instrument Date: 1938/07/29 Term: Registration Number: 8042 Effective Date: Registration Date: 1969/02/14 12:00:00AM Expiry Date: OCPC/MO Number: Purpose: Area: 160.000 Acres Land Affected: KAMLOOPS DISTRICT IN SEC 36 TWP 94 ALSO KNOWN AS LOT 716 GROUP 1 YALE DISTRICT CLSR BC120 Grantor(s): CROWN BRITISH COLUMBIA Grantee(s): CROWN CANADA Remarks: OC #1036 TRANSFERS MANAGEMENT & CONTROL SEE REG #4111-118 **BCR** Instrument Date: 1952/04/22 Term: Registration Number: X15039 Effective Date: Registration Date: 1973/03/26 12:00:00AM Expiry Date: OCPC/MO Number: Purpose: Area: 3.480 Acres Land Affected: (M3620) Grantor(s): 695 - Lower Nicola Grantee(s): TRANS MOUNTAIN PIPE LINE COMPANY Remarks: REQUESTS GRANTING OF EASEMENT

Printed on: 2016/03/15 03:53 pm Page 4 of 7



Reserve General Abstract Report

Selected Criteria:

Reserve: ZOHT 5

Printed on: 2016/03/15 03:53 pm UNCLASSIFIED

Reserve: 07227 - ZO	HT 5		
	Columbia/BRITISH COLUMBIA - Lower Nicola		
OCPC	- Lower Nicola		
	1052/02/10		
Instrument Date:		Term:	
Registration Number:	10972	Effective Date:	
Registration Date:	1969/06/27 12:00:00AM	Expiry Date:	
OCPC/MO Number:	PC #1953-378	Purpose:	
		Area:	3.480 Acres
Land Affected:	CLSR M3620		
Grantor(s):	CROWN CANADA		
Grantee(s):	TRANS-MOUNTAIN OIL PIPE LINE COMPANY		
Remarks:	PC #1953-378 AUTHORIZES EASEMENT - SEE REG #10848 & #10906		
ОСРС			
Instrument Date:	1955/02/25	Term:	
Registration Number:	280595	Effective Date:	
Registration Date:	2000/05/18 11:35:30AM	Expiry Date:	
OCPC/MO Number:	PC #1955-12/284	Purpose:	
Land Affected:	WHOLE OF RESERVE		
Grantor(s):	CROWN CANADA		
Grantee(s):	695 Lower Nicola		
Remarks:	PC #1955-12/284 - LOWER NICOLA TRIBE BE NOW KNOWN AS THE LOWER NICOLA, NOOAITCH AND SHACKAN BANDS AS SET OUT IN SCHEDULE ATTACHED - ZOHT NO. 5 UNDER LOWER NICOLA BAND		

Printed on: 2016/03/15 03:53 pm Page 5 of 7

Reserve General Abstract Report

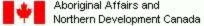
Selected Criteria:

Reserve: ZOHT 5

Printed on: 2016/03/15 03:53 pm UNCLASSIFIED

Reserve: 07227 - ZOHT 5 Region/Province: British Columbia/BRITISH COLUMBIA 695 - Lower Nicola **EASEMENT** Instrument Date: 1955/05/04 Term: Registration Number: 10848 Effective Date: Registration Date: 1969/06/23 12:00:00AM Expiry Date: OCPC/MO Number: Purpose: PIPELINE Area: 3.480 Acres Land Affected: CLSR M3620 Grantor(s): CROWN CANADA Grantee(s): TRANS-MOUNTAIN OIL PIPE LINE COMPANY Remarks: AUTHORIZING OCPC #1953-378 REG #10972 **EASEMENT** Instrument Date: 1958/08/03 Term: Registration Number: 10906 Effective Date: Registration Date: | 1969/06/25 | 12:00:00AM Expiry Date: OCPC/MO Number: Purpose: PIPELINE Area: 3.480 Acres Land Affected: CLSR M3620 Grantor(s): CROWN CANADA Grantee(s): TRANS MOUNTAIN OIL PIPE LINE COMPANY Remarks: AUTHORIZING OCPC #1953-378 REG #10972

Printed on: 2016/03/15 03:53 pm Page 6 of 7



Reserve: 07227 - ZOHT 5

INDIAN LANDS REGISTRY SYSTEM

Reserve General Abstract Report

Selected Criteria:

Reserve: ZOHT 5

Printed on: 2016/03/15 03:53 pm UNCLASSIFIED

•	Columbia/BRITISH COLUMBIA		
Band: 695	- Lower Nicola		
PROV OC			
Instrument Date:	1969/05/13	Term:	
Registration Number:	4111-118	Effective Date:	
Registration Date:	1971/02/26 12:00:00AM	Expiry Date:	
OCPC/MO Number:		Purpose:	
Land Affected:	WHOLE OF RESERVE		
Grantor(s):	CROWN BRITISH COLUMBIA		
Grantee(s):	CROWN CANADA		
Remarks:	OC #1555 WAIVES REVERSIONARY INTEREST IN PROV OC REG #8042		
CONSENT			
Instrument Date:	2014/12/19	Term:	
Registration Number:	6083518	Effective Date:	
Registration Date:	2014/12/23 4:31:00PM	Expiry Date:	
OCPC/MO Number:		Purpose:	
Land Affected:		1	
Grantor(s):	Crown Canada		
Grantee(s):	TRANS MOUNTAIN PIPELINE ULC		
Remarks:	CONSENT TO ASSIGNMENT OF EASEMENT #R10848.Trans Mountain Oil Pipeline Company has undergone a series of corporate transactions including corporate amalgamations, continuations and name changes pertinent to the consent to assignment of the Indenture		

--- END OF REPORT ---

Page 7 of 7 Printed on: 2016/03/15 03:53 pm