## **Reserve General Abstract Report**

Selected Criteria:

Reserve: JOEYASKA 2

Printed on: 2016/03/15 03:51 pm UNCLASSIFIED

| Reserve: 07224 - JO                                | EYASKA 2                          |                 |            |  |
|--|-----------------------------------|-----------------|------------|--|
| Region/Province: British Columbia/BRITISH COLUMBIA |                                   |                 |            |  |
| Band: 695 MINUTES OF DECISIO                       | - Lower Nicola                    |                 |            |  |
|  |                                   | 1               |            |  |
| Instrument Date:                                   |                                   | Term:           |            |  |
| Registration Number:                               | 134026                            | Effective Date: |            |  |
| Registration Date:                                 | 1991/05/27 10:43:25AM             | Expiry Date:    |            |  |
| OCPC/MO Number:                                    |                                   | Purpose:        |            |  |
| Land Affected:                                     |                                   |                 |            |  |
| Grantor(s):  | JOINT RESERVE COMMISSION          | N               |            |  |
| Grantee(s):  | 695 Lower Nicola                  |                 |            |  |
| Remarks:   | ALLOTS RESERVE PG 87              |                 |            |  |
| SURRENDER  |                                   |                 |            |  |
| Instrument Date:                                   | 1894/05/04                        | Term:           |            |  |
| Registration Number:                               | 3115-80                           | Effective Date: | 1904/04/23 |  |
| Registration Date:                                 | 1970/12/17 12:00:00AM             | Expiry Date:    |            |  |
| OCPC/MO Number:                                    |                                   | Purpose:        | MINERALS   |  |
| Land Affected:                                     | WHOLE OF RESERVE                  |                 |            |  |
| Grantor(s):  | 695 - Lower Nicola                |                 |            |  |
| Grantee(s):  | CROWN CANADA                      |                 |            |  |
| Remarks:   | s: ACCEPTING OCPC #743 REG #95819 |                 |            |  |
|  |                                   |                 |            |  |
|  |                                   |                 |            |  |
|  |                                   |                 |            |  |
|  |                                   |                 |            |  |
|  |                                   |                 |            |  |
|  |                                   |                 |            |  |
|  |                                   |                 |            |  |
|  |                                   |                 |            |  |
|  |                                   |                 |            |  |



## **Reserve General Abstract Report**

Selected Criteria:

Reserve: JOEYASKA 2

Printed on: 2016/03/15 03:51 pm UNCLASSIFIED

|                      | Columbia/BRITISH COLUMBIA                                    |                 |               |  |
|----------------------|--|-----------------|---------------|--|
| Band: 695            | - Lower Nicola   |                 |               |  |
| OCPC                 |  |                 |               |  |
| Instrument Date:     | 1904/04/23   | Term:           |               |  |
| Registration Number: | 95819  | Effective Date: |               |  |
| Registration Date:   | 1984/06/04 12:00:00AM  | Expiry Date:    |               |  |
| OCPC/MO Number:      |  | Purpose:        |               |  |
|                      |  | Area:           | 320.000 Acres |  |
| Land Affected:       | WHOLE OF RESERVE   |                 |               |  |
| Grantor(s):          | CROWN CANADA   |                 |               |  |
| Grantee(s):          | 695 Lower Nicola   |                 |               |  |
| Remarks:             | ACCEPTS SURRENDER REG #                                      | 3115-80         |               |  |
| MINUTES OF DECISIO   | N  |                 |               |  |
| Instrument Date:     | 1914/08/14   | Term:           |               |  |
| Registration Number: | 112954   | Effective Date: |               |  |
| Registration Date:   | 1987/07/20 12:00:00AM  | Expiry Date:    |               |  |
| OCPC/MO Number:      |  | Purpose:        |               |  |
|                      |  | Area:           | 320.000 Acres |  |
| Land Affected:       | KAMLOOPS DIST IN SEC 11 T                                    | TWP 91          |               |  |
| Grantor(s):          | ROYAL COMMISSION   |                 |               |  |
| Grantee(s):          | 695 Lower Nicola   |                 |               |  |
| Remarks:             | CONFIRMS RES PG#351 UNSIGNED & UNREG MIN OF DEC BK 24A PG258 |                 |               |  |
|                      |  |                 |               |  |
|                      |  |                 |               |  |
|                      |  |                 |               |  |
|                      |  |                 |               |  |
|                      |  |                 |               |  |
|                      |  |                 |               |  |



#### **INDIAN LANDS REGISTRY SYSTEM**

#### **Reserve General Abstract Report**

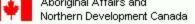
Selected Criteria:

Reserve: JOEYASKA 2

Printed on: 2016/03/15 03:51 pm UNCLASSIFIED

| _   | Columbia/BRITISH COLUMBIA<br>- Lower Nicola | 1   |                       |
|---|---|---|-----------------------|
| STATUTORY DECLARA   |   |   |                       |
|   |   | T   |                       |
| Instrument Date:  |   | Term:   |                       |
| Registration Number:  | 46430                                       | Effective Date:   |                       |
| Registration Date:  | 1976/04/09 8:32:00AM                        | Expiry Date:  |                       |
| OCPC/MO Number:   |   | Purpose:  |                       |
| Land Affected:  | WHOLE OF RESERVE                            |   |                       |
| Grantor(s):   | ELIAS ARTHUR JUKES                          |   |                       |
| Remarks:  |   | G A LEASE ISSUED TO GEORG<br>IT RESERVE (NOW JOEYASKA<br>G ORDER IN COUNCIL REG # | NO 2) - SEE SURRENDER |
| PROV OC   |   |   |                       |
| Instrument Date:  | 1923/07/26                                  | Term:   |                       |
| Registration Number:  | 92925                                       | Effective Date:   |                       |
| Registration Date:  | 1984/02/20 12:00:00AM                       | Expiry Date:  |                       |
| OCPC/MO Number:   |   | Purpose:  |                       |
|   |   | Area:   | 320.000 Acres         |
| Land Affected:  | KAMLOOPS DIST IN SEC 11                     | TWP 91  |                       |
| Grantor(s):   | CROWN BRITISH COLUMBIA                      |   |                       |
| Remarks: OC#911 CONFIRMS RESERVE & ACCEPTS MIN OF DEC REG #112954 |   |   |                       |
|   |   |   |                       |

Printed on: 2016/03/15 03:51 pm Page 3 of 11

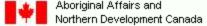


## **Reserve General Abstract Report**

Selected Criteria:

Reserve: JOEYASKA 2

| Printed on։ 2016/03/15 03։51 բ | om  |                      | UNCLASSIFIED  |
|--------------------------------|---|----------------------|---------------|
| Reserve: 07224 - JO            | EYASKA 2  |                      |               |
|                                | Columbia/BRITISH COLUMBIA                                 |                      |               |
| Band: 695 OCPC                 | - Lower Nicola  |                      |               |
| Instrument Date:               | 1924/07/19  | Term:                |               |
| Registration Number:           |   | Effective Date:      |               |
| region ación riamber           | 12075   | Effective Date.      |               |
| Registration Date:             | 1969/08/11 12:00:00AM                                     | Expiry Date:         |               |
| OCPC/MO Number:                | PC #1265  | Purpose:             |               |
|                                |   | Area:                | 320.000 Acres |
| Land Affected:                 | KAMLOOPS DIST IN SEC 11 T                                 | ΓWP 91               |               |
| Grantor(s):                    | CROWN CANADA  |                      |               |
| Remarks:                       | PC#1265 CONFIRMS RESERV                                   | 'E                   |               |
| PROV OC                        |   |                      |               |
| Instrument Date:               | 1938/07/29  | Term:                |               |
| Registration Number:           | 8042  | Effective Date:      |               |
| Registration Date:             | 1969/02/14 12:00:00AM                                     | Expiry Date:         |               |
| OCPC/MO Number:                |   | Purpose:             |               |
|                                |   | Area:                | 320.000 Acres |
| Land Affected:                 | KAMLOOPS DISTRICT IN SEC                                  | 11 TWP 91 CLSR TBC72 |               |
| Grantor(s):                    | CROWN BRITISH COLUMBIA                                    |                      |               |
| Grantee(s):                    | CROWN CANADA  |                      |               |
| Remarks:                       | OC #1036 TRANSFERS MANAGEMENT & CONTROL SEE REG #4111-118 |                      |               |
|                                |   |                      |               |
|                                |   |                      |               |
|                                |   |                      |               |
|                                |   |                      |               |
|                                |   |                      |               |
|                                |   |                      |               |
|                                |   |                      |               |



#### **INDIAN LANDS REGISTRY SYSTEM**

#### **Reserve General Abstract Report**

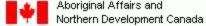
Selected Criteria:

Reserve: JOEYASKA 2

Printed on: 2016/03/15 03:51 pm UNCLASSIFIED

| <del>-</del>         | Columbia/BRITISH COLUMBIA<br>- Lower Nicola                |                       |             |
|----------------------|--|-----------------------|-------------|
| BCR                  |  |                       |             |
| Instrument Date:     | 1952/04/22   | Term:                 |             |
| Registration Number: | X15039   | Effective Date:       |             |
| Registration Date:   | 1973/03/26 12:00:00AM                                      | Expiry Date:          |             |
| OCPC/MO Number:      |  | Purpose:              |             |
| Land Affected:       | CLSR M3622   |                       |             |
| Grantor(s):          | 695 - Lower Nicola   |                       |             |
| Grantee(s):          | TRANS MOUNTAIN OIL PIPEL                                   | INE COMPANY           |             |
| Remarks:             | OCPC#1953-378 AUTHORIZI                                    | NG R/W SEE REG #10972 |             |
| ОСРС                 |  |                       |             |
| Instrument Date:     | 1953/03/19   | Term:                 |             |
| Registration Number: | 10972  | Effective Date:       |             |
|                      |  | - · ·                 |             |
| Registration Date:   | 1969/06/27 12:00:00AM                                      | Expiry Date:          |             |
| OCPC/MO Number:      | PC #1953-378   | Purpose:              | PIPELINE    |
|                      |  | Area:                 | 3.150 Acres |
| Land Affected:       | CLSR M3622   |                       |             |
| Grantor(s):          | CROWN CANADA   |                       |             |
| Grantee(s):          | TRANS-MOUNTAIN OIL PIPE I                                  | INE COMPANY           |             |
| Remarks:             | PC #1953-378 AUTHORIZES EASEMENT - SEE REG #10848 & #10906 |                       |             |
|                      |  |                       |             |

Printed on: 2016/03/15 03:51 pm Page 5 of 11



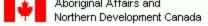
## **Reserve General Abstract Report**

Selected Criteria:

Reserve: JOEYASKA 2

Printed on: 2016/03/15 03:51 pm UNCLASSIFIED

| Reserve: 07224 - JO  | EYASKA 2   |                        |             |  |  |  |
|----------------------|--|------------------------|-------------|--|--|--|
| •                    | Columbia/BRITISH COLUMBIA  |                        |             |  |  |  |
|                      | - Lower Nicola   |                        |             |  |  |  |
| ОСРС                 |  |                        |             |  |  |  |
| Instrument Date:     |  | Term:                  |             |  |  |  |
| Registration Number: | 280595   | 280595 Effective Date: |             |  |  |  |
| Registration Date:   | 2000/05/18 11:35:30AM  | Expiry Date:           |             |  |  |  |
| OCPC/MO Number:      | PC #1955-12/284  | Purpose:               |             |  |  |  |
| Land Affected:       | WHOLE OF RESERVE   |                        |             |  |  |  |
| Grantor(s):          | CROWN CANADA   |                        |             |  |  |  |
| Grantee(s):          | 695 Lower Nicola   |                        |             |  |  |  |
| Remarks:             | PC #1955-12/284 - LOWER NICOLA TRIBE BE NOW KNOWN AS THE LOWER NICOLA, NOOAITCH AND SHACKAN BANDS AS SET OUT IN SCHEDULE ATTACHED - JOEYASKA 2 UNDER LOWER NICOLA BAND |                        |             |  |  |  |
| EASEMENT             |  |                        |             |  |  |  |
| Instrument Date:     | 1955/05/04   | Term:                  |             |  |  |  |
| Registration Number: | 10848  | Effective Date:        | 1955/05/04  |  |  |  |
| Registration Date:   | 1969/06/23 12:00:00AM  | Expiry Date:           |             |  |  |  |
| OCPC/MO Number:      |  | Purpose:               | PIPELINE    |  |  |  |
|                      |  | Area:                  | 3.150 Acres |  |  |  |
| Land Affected:       | CLSR M3622   |                        |             |  |  |  |
| Grantor(s):          | CROWN CANADA   |                        |             |  |  |  |
| Grantee(s):          | TRANS MOUNTAIN OIL PIPELINE COMPANY  |                        |             |  |  |  |
| Remarks:             | AUTHORIZING OCPC #1953-378 REG #10972  |                        |             |  |  |  |
|                      |  |                        |             |  |  |  |
|                      |  |                        |             |  |  |  |
|                      |  |                        |             |  |  |  |
|                      |  |                        |             |  |  |  |
|                      |  |                        |             |  |  |  |



#### **INDIAN LANDS REGISTRY SYSTEM**

#### **Reserve General Abstract Report**

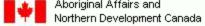
Selected Criteria:

Reserve: JOEYASKA 2

Printed on: 2016/03/15 03:51 pm UNCLASSIFIED

| •                    | Columbia/BRITISH COLUMBIA<br>- Lower Nicola               |                 |             |
|----------------------|---|-----------------|-------------|
| EASEMENT             |   |                 |             |
| Instrument Date:     | 1958/08/03  | Term:           |             |
| Registration Number: | 10906   | Effective Date: |             |
| Registration Date:   | 1969/06/25 12:00:00AM                                     | Expiry Date:    |             |
| OCPC/MO Number:      |   | Purpose:        | PIPELINE    |
|                      |   | Area:           | 3.150 Acres |
| Land Affected:       | CLSR M3622  |                 |             |
| Grantor(s):          | CROWN CANADA  |                 |             |
| Grantee(s):          | TRANS MOUNTAIN OIL PIPEL                                  | INE COMPANY     |             |
| Remarks:             | AUTHORIZING OCPC #1953-                                   | 378 REG #10972  |             |
| PROV OC              |   |                 |             |
| Instrument Date:     | 1969/05/13  | Term:           |             |
| Registration Number: | 4111-118  | Effective Date: |             |
| Registration Date:   | 1971/02/26 12:00:00AM                                     | Expiry Date:    |             |
| OCPC/MO Number:      |   | Purpose:        |             |
| Land Affected:       | WHOLE OF RESERVE  |                 |             |
| Grantor(s):          | CROWN BRITISH COLUMBIA                                    |                 |             |
| Grantee(s):          | CROWN CANADA  |                 |             |
| Remarks:             | OC#1555 WAIVES REVERSIONARY INTEREST IN PROV OC REG #8042 |                 |             |
|                      |   |                 |             |

Printed on: 2016/03/15 03:51 pm Page 7 of 11



#### **INDIAN LANDS REGISTRY SYSTEM**

#### **Reserve General Abstract Report**

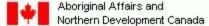
Selected Criteria:

Reserve: JOEYASKA 2

Printed on: 2016/03/15 03:51 pm UNCLASSIFIED

| <del>-</del>         | Columbia/BRITISH COLUMBIA<br>- Lower Nicola          |                         |                 |
|----------------------|--|-------------------------|-----------------|
| PERMIT               |  |                         |                 |
| Instrument Date:     | 1979/12/18   | Term:                   |                 |
| Registration Number: | 69888  | Effective Date:         | 1952/04/22      |
| Registration Date:   | 1980/07/14 12:00:00AM                                | Expiry Date:            |                 |
| OCPC/MO Number:      |  | Purpose:                | HYDRO LINE      |
| Land Affected:       | PTN OUTLINED IN RED ON SO                            | CHEDULE A ATTD          |                 |
| Grantor(s):          | CROWN CANADA   |                         |                 |
| Grantee(s):          | BRITISH COLUMBIA TELEPHO<br>BRITISH COLUMBIA HYDRO 8 |                         |                 |
| Remarks:             | ALSO COMMUNICATION PURI                              | POSES BCR REG #85655,#1 | 06018,& #106019 |
| BCR                  |  |                         |                 |
| Instrument Date:     | 1982/11/17   | Term:                   |                 |
| Registration Number: | 85655  | Effective Date:         | 1982/12/22      |
| Registration Date:   | 1983/01/17 12:00:00AM                                | Expiry Date:            |                 |
| OCPC/MO Number:      |  | Purpose:                |                 |
| Land Affected:       | AS SHOWN IN RED SKETCH A                             | ATTD                    |                 |
| Grantor(s):          | 695 - Lower Nicola<br>CROWN CANADA                   |                         |                 |
| Grantee(s):          | BRITISH COLUMBIA TELEPHONE COMPANY                   |                         |                 |
| Remarks:             | EXTENSION OF PERMIT REG #69888                       |                         |                 |
|                      |  |                         |                 |

Printed on: 2016/03/15 03:51 pm Page 8 of 11



#### **INDIAN LANDS REGISTRY SYSTEM**

#### **Reserve General Abstract Report**

Selected Criteria:

Reserve: JOEYASKA 2

Printed on: 2016/03/15 03:51 pm UNCLASSIFIED

| _                    | Columbia/BRITISH COLUMBIA<br>- Lower Nicola                                 |                 |            |
|----------------------|---|-----------------|------------|
| BCR 093              | - Lower Micola  |                 |            |
|                      |   | 1               |            |
| Instrument Date:     |   | Term:           |            |
| Registration Number: | 106018  | Effective Date: | 1986/02/17 |
| Registration Date:   | 1986/03/27 12:00:00AM   | Expiry Date:    |            |
| OCPC/MO Number:      |   | Purpose:        |            |
| Land Affected:       | AS SHOWN IN RED DRAWING   | G ATTD          |            |
| Grantor(s):          | 695 - Lower Nicola<br>CROWN CANADA  |                 |            |
| Grantee(s):          | BRITISH COLUMBIA TELEPHO<br>BRITISH COLUMBIA HYDRO 8                        |                 |            |
| Remarks:             | EXTENSION OF PERMIT REG   | #69888          |            |
| BCR                  |   |                 |            |
| Instrument Date:     | 1985/11/28  | Term:           |            |
| Registration Number: | 106019  | Effective Date: | 1986/02/17 |
| Registration Date:   | 1986/03/27 12:00:00AM   | Expiry Date:    |            |
| OCPC/MO Number:      |   | Purpose:        |            |
| Land Affected:       | AS SHOWN IN RED DRAWING   | G ATTD          |            |
| Grantor(s):          | 695 - Lower Nicola<br>CROWN CANADA  |                 |            |
| Grantee(s):          | BRITISH COLUMBIA TELEPHONE COMPANY BRITISH COLUMBIA HYDRO & POWER AUTHORITY |                 |            |
| Remarks:             | EXTENSION LINE OF PERMIT REG #69888   |                 |            |
|                      |   |                 |            |

Printed on: 2016/03/15 03:51 pm Page 9 of 11

# Affaires autochtones et

## **INDIAN LANDS REGISTRY SYSTEM**

#### **Reserve General Abstract Report**

Selected Criteria:

Reserve: JOEYASKA 2

Printed on: 2016/03/15 03:51 pm UNCLASSIFIED

Reserve: 07224 - JOEYASKA 2 Region/Province: British Columbia/BRITISH COLUMBIA Band: 695 - Lower Nicola **DESIGNATION** Term: 99y 0m 0d Instrument Date: 1998/01/10 Registration Number: 262355 Effective Date: 1998/06/11 Registration Date: 1998/07/07 8:37:45AM Expiry Date: 2097/06/10 OCPC/MO Number: Purpose: FOR LEASE Land Affected: LOT 9 RSBC 2836 Grantor(s): 695 - Lower Nicola Grantee(s): CROWN CANADA Remarks: ACCEPTING OCPC #1998-1024 ATT'D **OCPC** Instrument Date: 1998/06/11 Term: Registration Number: 262355 Effective Date: Registration Date: 1998/07/07 8:37:45AM Expiry Date: OCPC/MO Number: PC #1998-1024 Purpose: Land Affected: LOT 9 RSBC 2836 Grantor(s): CROWN CANADA Remarks: PC #1998-1024 DATED JUNE 11 1998 ACCEPTING DESIGNATION ATT.

#### **Reserve General Abstract Report**

Selected Criteria:

Reserve: JOEYASKA 2

Printed on: 2016/03/15 03:51 pm UNCLASSIFIED

Reserve: 07224 - JOEYASKA 2

Region/Province: British Columbia/BRITISH COLUMBIA

Band: 695 - Lower Nicola

| CONSENT              |                    |                         |   |                        |
|----------------------|--------------------|-------------------------|---|------------------------|
| Instrument Date:     | 2014/12/19         |                         | Term:   |                        |
| Registration Number: | 6083518            |                         | Effective Date:   |                        |
| Registration Date:   | 2014/12/23 4:31:0  | 00PM                    | Expiry Date:  |                        |
| OCPC/MO Number:      |                    |                         | Purpose:  |                        |
| Land Affected:       |                    |                         |   |                        |
| Grantor(s):          | Crown Canada       |                         |   |                        |
| Grantee(s):          | TRANS MOUNTAIN P   | IPELINE                 | ULC   |                        |
| Remarks:             | Company has underg | gone a se<br>tinuation: | OF EASEMENT #R10848. Transeries of corporate transactions and name changes pertinen | ns including corporate |

--- END OF REPORT ---

Page 11 of 11 Printed on: 2016/03/15 03:51 pm