

Instrument Report

Sorted by: Instrument Date

Selected Criteria: Registry: ILRS Band: 695 - Lower Nicola

Instrument Type: Permit, Lease, Easement

Instrument: Effective Pertains To: Both Include Sub-surface Parcels: No

Printed on: 2016/03/15 03:48 pm UNCLASSIFIED

Region/Province: British Columbia/BRITISH COLUMBIA

Reserve: 07223 - NICOLA MAMEET 1

Band: 695 - Lower Nicola

Permit

Reserve General

Instrument Date: 1966/11/15 Term:

Registration Number X10429 Effective Date: 1966/11/15

Registration Date: 1972/02/17 12:00:00AM Expiry Date:

Actual Expiry Date:

Purpose: HYDRO & COMMUNIC Area:

IOGC #:

Land Affected: RIGHT OF WAY OVER RESERVE AS SHOWN ON CLSR PLANS 50999 AND 52058

Grantor(s): CROWN CANADA

Grantee(s): BRITISH COLUMBIA HYDRO AND POWER AUTHORITY

Remarks: FOR AS LONG AS REQUIRED FOR THE PURPOSE OF DISTRIBUTION AND

TRANSMISSION OF ELECTRICAL ENERGY AND FOR COMMUNICATION PURPOS

- APPROVING BCR ATTACHED

PIN: 902528834 <-TRANSMISSION LINE R/W-> CLSR 52058

Instrument Date: 1966/11/15 Term:

Registration Number X10429 Effective Date: 1966/11/15

Registration Date: 1972/02/17 12:00:00AM Expiry Date:

Actual Expiry Date:

Purpose: HYDRO & COMMUNIC Area:

IOGC #:

Land Affected: RIGHT OF WAY OVER RESERVE AS SHOWN ON CLSR PLANS 50999 AND 52058

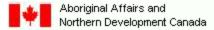
Grantor(s): CROWN CANADA

Grantee(s): BRITISH COLUMBIA HYDRO AND POWER AUTHORITY

Remarks: FOR AS LONG AS REQUIRED FOR THE PURPOSE OF DISTRIBUTION AND

TRANSMISSION OF ELECTRICAL ENERGY AND FOR COMMUNICATION PURPOS

- APPROVING BCR ATTACHED



Instrument Report

Sorted by: Instrument Date

Printed on: 2016/03/15 03:48 pm UNCLASSIFIED

Region/Province: British Columbia/BRITISH COLUMBIA

Reserve: 07223 - NICOLA MAMEET 1 Band: 695 - Lower Nicola

Permit

PIN: 902528835 <- TRANSMISSION LINE R/W-> CLSR 52058

Instrument Date: 1966/11/15 Term:

Registration Number X10429 Effective Date: 1966/11/15

Registration Date: 1972/02/17 12:00:00AM Expiry Date:

Actual Expiry Date:

Purpose: HYDRO & COMMUNIC Area:

IOGC #:

Land Affected: RIGHT OF WAY OVER RESERVE AS SHOWN ON CLSR PLANS 50999 AND 52058

Grantor(s): CROWN CANADA

Grantee(s): BRITISH COLUMBIA HYDRO AND POWER AUTHORITY

Remarks: FOR AS LONG AS REQUIRED FOR THE PURPOSE OF DISTRIBUTION AND

TRANSMISSION OF ELECTRICAL ENERGY AND FOR COMMUNICATION PURPOS

- APPROVING BCR ATTACHED

PIN: 902528836 <-R/W-> CLSR 50999

Instrument Date: 1966/11/15 Term:

Registration Number X10429 Effective Date: 1966/11/15

Registration Date: 1972/02/17 12:00:00AM Expiry Date:

Actual Expiry Date:

Purpose: HYDRO & COMMUNIC Area:

IOGC #:

Land Affected: RIGHT OF WAY OVER RESERVE AS SHOWN ON CLSR PLANS 50999 AND 52058

Grantor(s): CROWN CANADA

Grantee(s): BRITISH COLUMBIA HYDRO AND POWER AUTHORITY

Remarks: FOR AS LONG AS REQUIRED FOR THE PURPOSE OF DISTRIBUTION AND

TRANSMISSION OF ELECTRICAL ENERGY AND FOR COMMUNICATION PURPOS

- APPROVING BCR ATTACHED

Reserve General

Instrument Date: 1974/03/01 Term:

Registration Number 51310 Effective Date: 1974/03/01

Registration Date: 1977/03/09 12:00:00AM Expiry Date:

Actual Expiry Date:

Purpose: POWERLINE Area:

IOGC #:

Land Affected: PORTION OF RESERVE AS SHOWN OUTLINED IN RED ON SCHEDULE A

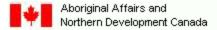
ATTACHED

Grantor(s): CROWN CANADA

Grantee(s): BRITISH COLUMBIA HYDRO AND POWER AUTHORITY

Remarks: FOR AS LONG AS REQUIRED FOR THE DISTRIBUTION AND TRANSMISSION OF

ELECTRICAL ENERGY DIRECTLY TO CUSTOMERS ON RESERVE



Instrument Report

Sorted by: Instrument Date

Printed on: 2016/03/15 03:48 pm UNCLASSIFIED

Region/Province: British Columbia/BRITISH COLUMBIA

Reserve: 07223 - NICOLA MAMEET 1 Band: 695 - Lower Nicola

Permit

Reserve General

Instrument Date: 1975/12/29 Term:

Registration Number 48083 Effective Date: 1975/12/29

Registration Date: 1976/07/20 12:00:00AM Expiry Date:

Actual Expiry Date:

Purpose: POWERLINE Area:

IOGC #:

Land Affected: PORTION OF RESERVE AS SHOWN IN RED ON SCHEDULE A ATTACHED

Grantor(s): CROWN CANADA

Grantee(s): BRITISH COLUMBIA HYDRO AND POWER AUTHORITY

Remarks: FOR AS LONG AS REQUIRED FOR THE TRANSMISSION AND DISTRIBUTION OF

ELECTRICAL ENERGY DIRECTLY TO CUSTOMERS

Reserve General

Instrument Date: 1976/09/20 Term:

Registration Number 52576 Effective Date: 1976/09/20

Registration Date: 1977/05/09 12:00:00AM Expiry Date:

Actual Expiry Date:

Purpose: POWERLINE Area:

IOGC #:

Land Affected: PORTION OF RESERVE AS SHOWN OUTLINED IN RED ON SCHEDULE A

ATTACHED

Grantor(s): CROWN CANADA

Grantee(s): BRITISH COLUMBIA HYDRO AND POWER AUTHORITY

Remarks: GRANTS THE RIGHT TO CONSTRUCT OPERATE AND MAINTAIN ONE OR MORE

LINES FOR THE TRANSMISSION AND DISTRIBUTION OF ELECTRICAL ENERGY

ALSO TO CONSTRUCT EXTENSIONS OF ORIGINAL LINES SUBJECT TO SKETCHES TO BE PROVIDED AND CONSENT OF BAND AND CROWN TO BE

OBTAINED

Reserve General

Instrument Date: 1976/11/29 Term:

Registration Number 54437 Effective Date: 1976/11/29

Registration Date: 1977/08/29 12:00:00AM Expiry Date:

Actual Expiry Date:

Purpose: HYDRO & COMMUNIC Area:

IOGC #:

Land Affected: PORTION OF RESERVE AS SHOWN OUTLINED IN RED ON SCHEDULE A

ATTACHED

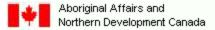
Grantor(s): CROWN CANADA

Grantee(s): BRITISH COLUMBIA TELEPHONE COMPANY

BRITISH COLUMBIA HYDRO AND POWER AUTHORITY

Remarks: FOR AS LONG AS REQUIRED FOR THE DISTRIBUTION AND TRANSMISSION OF

ELECTRICAL ENERGY AND TELECOMMUNICATIONS DIRECTLY TO CUSTOMERS



Instrument Report

Sorted by: Instrument Date

Printed on: 2016/03/15 03:48 pm UNCLASSIFIED

Region/Province: British Columbia/BRITISH COLUMBIA

Reserve: 07223 - NICOLA MAMEET 1

Band: 695 - Lower Nicola

Permit

Reserve General

Instrument Date: 1978/08/02 Term:

Registration Number 61036 Effective Date: 1978/08/02

Registration Date: 1978/12/05 12:00:00AM Expiry Date:

Actual Expiry Date:

Purpose: HYDRO & COMMUNIC Area:

IOGC #:

Land Affected: PORTION OF RESERVE AS SHOWN OUTLINED IN RED ON SCHEDULE A

ATTACHED

Grantor(s): CROWN CANADA

Grantee(s): BRITISH COLUMBIA TELEPHONE COMPANY

BRITISH COLUMBIA HYDRO AND POWER AUTHORITY

Remarks: FOR AS LONG AS REQUIRED FOR THE DISTRIBUTION AND TRANSMISSION OF

ELECTRICAL ENERGY AND FOR COMMUNICATION PURPOSES

Reserve General

Instrument Date: 1980/01/22 Term:

Registration Number 70321 Effective Date: 1980/01/22

Registration Date: 1980/08/13 12:00:00AM Expiry Date:

Actual Expiry Date:

Purpose: HYDRO & COMMUNIC Area:

IOGC #:

Land Affected: PORTION OF RESERVE AS SHOWN OUTLINED IN RED ON SCHEDULE A

ATTACHED

Grantor(s): CROWN CANADA

Grantee(s): BRITISH COLUMBIA TELEPHONE COMPANY

BRITISH COLUMBIA HYDRO AND POWER AUTHORITY

Remarks: FOR AS LONG AS REQUIRED FOR THE DISTRIBUTION AND TRANSMISSION OF

ELECTRICAL ENERGY AND FOR COMMUNICATION PURPOSES

PIN: 902006612 LOT 93 CLSR 58927

Instrument Date: 1998/01/27 Term: 99y 0m 0d

Registration Number 259837 Effective Date: 1994/01/01

Registration Date: 1998/03/13 11:29:21AM Expiry Date: 2092/12/31

Actual Expiry Date:

Purpose: PIPELINE Area:

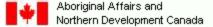
IOGC #:

Land Affected: LOT 93 CLSR 58927 PORTION BEING A RIGHT OF WAY AS SHOWN ON CLSR

77358

Grantor(s): CROWN CANADA
Grantee(s): BC GAS UTILITY LTD

Remarks:



Instrument Report

Sorted by: Instrument Date

Printed on: 2016/03/15 03:48 pm UNCLASSIFIED

Region/Province: British Columbia/BRITISH COLUMBIA

Reserve: 07223 - NICOLA MAMEET 1

Band: 695 - Lower Nicola

Permit

PIN: 902006277 LOT 78 CLSR 58518

Instrument Date: 1998/01/27 Term: 99y 0m 0d
Registration Number 259837 Effective Date: 1994/01/01
Registration Date: 1998/03/13 11:29:21AM Expiry Date: 2092/12/31

Actual Expiry Date:

Purpose: PIPELINE Area:

IOGC #:

Land Affected: LOT 78 CLSR 77358 PORTION BEING A RIGHT OF WAY & CANCELLED RIGHT (

WAY AS SHOWN ON CLSR 77358

Grantor(s): CROWN CANADA
Grantee(s): BC GAS UTILITY LTD

Remarks:

PIN: 902505670 LOT 78-1 CLSR 81220

Instrument Date: 1998/01/27 Term: 99y 0m 0d
Registration Number 259837 Effective Date: 1994/01/01
Registration Date: 1998/03/13 11:29:21AM Expiry Date: 2092/12/31

Actual Expiry Date:

Purpose: PIPELINE Area:

IOGC #:

Land Affected: LOT 78 CLSR 58518 PORTION BEING A RIGHT OF WAY & CANCELLED RIGHT (

WAY AS SHOWN ON CLSR 77358

Grantor(s): CROWN CANADA
Grantee(s): BC GAS UTILITY LTD

Remarks:

PIN: 902505671 LOT 78-2 CLSR 81220

Instrument Date: 1998/01/27 Term: 99y 0m 0d

Registration Number 259837 Effective Date: 1994/01/01

Registration Date: 1998/03/13 11:29:21AM Expiry Date: 2092/12/31

Actual Expiry Date:

Purpose: PIPELINE Area:

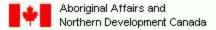
IOGC #:

Land Affected: LOT 78 CLSR 58518 PORTION BEING A RIGHT OF WAY & CANCELLED RIGHT (

WAY AS SHOWN ON CLSR 77358

Grantor(s): CROWN CANADA
Grantee(s): BC GAS UTILITY LTD

Remarks:



Instrument Report

Sorted by: Instrument Date

Printed on: 2016/03/15 03:48 pm UNCLASSIFIED

Region/Province: British Columbia/BRITISH COLUMBIA

Reserve: 07223 - NICOLA MAMEET 1

Band: 695 - Lower Nicola

Easement

Reserve General

Instrument Date: 1956/03/01 Term:

Registration Number 1263-10 Effective Date: 1956/03/01

Registration Date: 1970/05/04 12:00:00AM Expiry Date:

Actual Expiry Date:

Purpose: GAS PIPELINE Area: 0.00 Acres

IOGC #:

Land Affected: RIGHT OF WAY IN RESERVE ACCORDING TO CLSR PLAN 4722

Grantor(s): CROWN CANADA

Grantee(s): WESTCOAST TRANSMISSION COMPANY LIMITED

Remarks: GAS PIPELINE RIGHT-OF-WAY AS PER CONDITIONS AS SET OUT IN

AGREEMENT - SEE AUTHORIZING ORDER IN COUNCIL PC #1955-1535

ATTACHED

PIN: 902528827 <-GAS PIPELINE R/W-> CLSR 4722

Instrument Date: 1956/03/01 Term:

Registration Number 1263-10 Effective Date: 1956/03/01

Registration Date: 1970/05/04 12:00:00AM Expiry Date:

Actual Expiry Date:

Purpose: GAS PIPELINE Area: 0.00 Acres

IOGC #:

Land Affected: RIGHT OF WAY IN RESERVE ACCORDING TO CLSR PLAN 4722

Grantor(s): CROWN CANADA

Grantee(s): WESTCOAST TRANSMISSION COMPANY LIMITED

Remarks: GAS PIPELINE RIGHT-OF-WAY AS PER CONDITIONS AS SET OUT IN

AGREEMENT - SEE AUTHORIZING ORDER IN COUNCIL PC #1955-1535

ATTACHED

PIN: 902528828 <-GAS PIPELINE R/W -> CLSR 4722

Instrument Date: 1956/03/01 Term:

Registration Number 1263-10 Effective Date: 1956/03/01

Registration Date: 1970/05/04 12:00:00AM Expiry Date:

Actual Expiry Date:

Purpose: GAS PIPELINE Area: 0.00 Acres

IOGC #:

Land Affected: RIGHT OF WAY IN RESERVE ACCORDING TO CLSR PLAN 4722

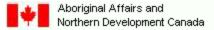
Grantor(s): CROWN CANADA

Grantee(s): WESTCOAST TRANSMISSION COMPANY LIMITED

Remarks: GAS PIPELINE RIGHT-OF-WAY AS PER CONDITIONS AS SET OUT IN

AGREEMENT - SEE AUTHORIZING ORDER IN COUNCIL PC #1955-1535

ATTACHED



Instrument Report

Sorted by: Instrument Date

Printed on: 2016/03/15 03:48 pm UNCLASSIFIED

Region/Province: British Columbia/BRITISH COLUMBIA

Reserve: 07223 - NICOLA MAMEET 1

Band: 695 - Lower Nicola

Easement

PIN: 902528829 <- R/W-> CLSR 4722

Instrument Date: 1956/03/01 Term:

Registration Number 1263-10 Effective Date: 1956/03/01

Registration Date: 1970/05/04 12:00:00AM Expiry Date:

Actual Expiry Date:

Purpose: GAS PIPELINE Area: 0.00 Acres

IOGC #:

Land Affected: RIGHT OF WAY IN RESERVE ACCORDING TO CLSR PLAN 4722

Grantor(s): CROWN CANADA

Grantee(s): WESTCOAST TRANSMISSION COMPANY LIMITED

Remarks: GAS PIPELINE RIGHT-OF-WAY AS PER CONDITIONS AS SET OUT IN

AGREEMENT - SEE AUTHORIZING ORDER IN COUNCIL PC #1955-1535

ATTACHED

Reserve General

Instrument Date: 1959/04/10 Term:

Registration Number 10932 Effective Date: 1959/04/10

Registration Date: 1969/06/26 12:00:00AM Expiry Date:

Actual Expiry Date:

Purpose: GAS PIPELINE Area: 8.84 Acres

IOGC #:

Land Affected: RIGHT OF WAY AS PER SCHEDULE ENCLOSED CLSR PLAN 4574

Grantor(s): CROWN CANADA

Grantee(s): INLAND NATURAL GAS CO LTD

Remarks: FOR AS LONG AS REQUIRED FOR GAS PIPELINE THROUGH RESERVE AS PER

CONDITIONS IN AGREEMENT

PIN: 902528830 <-R/W-> CLSR 4574

Instrument Date: 1959/04/10 Term:

Registration Number 10932 Effective Date: 1959/04/10

Registration Date: 1969/06/26 12:00:00AM Expiry Date:

Actual Expiry Date:

Purpose: GAS PIPELINE Area: 8.84 Acres

IOGC #:

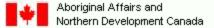
Land Affected: RIGHT OF WAY AS PER SCHEDULE ENCLOSED CLSR PLAN 4574

Grantor(s): CROWN CANADA

Grantee(s): INLAND NATURAL GAS CO LTD

Remarks: FOR AS LONG AS REQUIRED FOR GAS PIPELINE THROUGH RESERVE AS PER

CONDITIONS IN AGREEMENT



Instrument Report

Sorted by: Instrument Date

UNCLASSIFIED Printed on: 2016/03/15 03:48 pm

Region/Province: British Columbia/BRITISH COLUMBIA

Reserve: 07223 - NICOLA MAMEET 1

Band: 695 - Lower Nicola

Easement

PIN: 902528831 <- R/W -> CLSR 4574

> Instrument Date: 1959/04/10 Term:

Registration Number 10932 Effective Date: 1959/04/10

Registration Date: 1969/06/26 12:00:00AM Expiry Date:

Actual Expiry Date:

Purpose: GAS PIPELINE Area: 8.84 Acres

IOGC #:

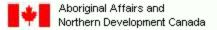
Land Affected: RIGHT OF WAY AS PER SCHEDULE ENCLOSED CLSR PLAN 4574

Grantor(s): CROWN CANADA

Grantee(s): INLAND NATURAL GAS CO LTD

Remarks: FOR AS LONG AS REQUIRED FOR GAS PIPELINE THROUGH RESERVE AS PER

CONDITIONS IN AGREEMENT



Instrument Report

Sorted by: Instrument Date

Printed on: 2016/03/15 03:48 pm UNCLASSIFIED

Region/Province: British Columbia/BRITISH COLUMBIA

Reserve: 07224 - JOEYASKA 2 Band: 695 - Lower Nicola

Permit

Reserve General

Instrument Date: 1979/12/18 Term:

Registration Number 69888 Effective Date: 1952/04/22

Registration Date: 1980/07/14 12:00:00AM Expiry Date:

Actual Expiry Date:

Purpose: HYDRO LINE Area:

IOGC #:

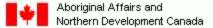
Land Affected: PTN OUTLINED IN RED ON SCHEDULE A ATTD

Grantor(s): CROWN CANADA

Grantee(s): BRITISH COLUMBIA TELEPHONE COMPANY

BRITISH COLUMBIA HYDRO & POWER AUTHORITY

Remarks: ALSO COMMUNICATION PURPOSES BCR REG #85655, #106018, & #106019



Instrument Report

Sorted by: Instrument Date

Printed on: 2016/03/15 03:48 pm UNCLASSIFIED

Region/Province: British Columbia/BRITISH COLUMBIA

Reserve: 07224 - JOEYASKA 2 Band: 695 - Lower Nicola

Easement

PIN: 900039149 TWO 6 ACRES NOPLAN

Instrument Date: 1955/05/04 Term:
Registration Number 10848 Effective Date:
Registration Date: 1969/06/23 12:00:00AM Expiry Date:

Actual Expiry Date:

Purpose: PIPELINE Area: 3.15 Acres

IOGC #:

Land Affected: PTN OF TWO 6 ACRES SHOWN ON CLSR M3622

Grantor(s): CROWN CANADA

Grantee(s): TRANS MOUNTAIN OIL PIPELINE COMPANY

Remarks: AUTHORIZING OCPC #1953-378 REG #10972

PIN: 900039107 20 ACRES NOPLAN

Instrument Date: 1955/05/04 Term:
Registration Number 10848 Effective Date:
Registration Date: 1969/06/23 12:00:00AM Expiry Date:

Actual Expiry Date:

Purpose: PIPELINE Area: 3.15 Acres

IOGC #:

Land Affected: PTN OF 20 ACRES SHOWN ON CLSR M3622

Grantor(s): CROWN CANADA

Grantee(s): TRANS MOUNTAIN OIL PIPELINE COMPANY

Remarks: AUTHORIZING OCPC #1953-378 REG #10972

Reserve General

Instrument Date: 1955/05/04 Term:

Registration Number 10848 Effective Date: 1955/05/04

Registration Date: 1969/06/23 12:00:00AM Expiry Date:

Actual Expiry Date:

Purpose: PIPELINE Area: 3.15 Acres


IOGC #:

Land Affected: CLSR M3622

Grantor(s): CROWN CANADA

Grantee(s): TRANS MOUNTAIN OIL PIPELINE COMPANY

Remarks: AUTHORIZING OCPC #1953-378 REG #10972



Instrument Report

Sorted by: Instrument Date

Printed on: 2016/03/15 03:48 pm UNCLASSIFIED

Region/Province: British Columbia/BRITISH COLUMBIA

Reserve: 07224 - JOEYASKA 2 Band: 695 - Lower Nicola

Easement

PIN: 902529368 <-PIPELINE EASEMENT-> CLSR M3622

Instrument Date: 1955/05/04 Term:

Registration Number 10848 Effective Date: 1955/05/04

Registration Date: 1969/06/23 12:00:00AM Expiry Date:

Actual Expiry Date:

Purpose: PIPELINE Area: 3.15 Acres

IOGC #:

Land Affected: CLSR M3622

Grantor(s): CROWN CANADA

Grantee(s): TRANS MOUNTAIN OIL PIPELINE COMPANY

Remarks: AUTHORIZING OCPC #1953-378 REG #10972

PIN: 900039107 20 ACRES NOPLAN

Instrument Date: 1958/08/03 Term:
Registration Number 10906 Effective Date:
Registration Date: 1969/06/25 12:00:00AM Expiry Date:

Actual Expiry Date:

Purpose: PIPELINE Area:

IOGC #:

Land Affected: PTN OF 20 ACRES SHOWN ON CLSR M3622

Grantor(s): CROWN CANADA

Grantee(s): TRANS MOUNTAIN OIL PIPELINE COMPANY

Remarks: AUTHORIZING OCPC #1953-378 REG #10972

PIN: 900039149 TWO 6 ACRES NOPLAN

Instrument Date: 1958/08/03 Term:
Registration Number 10906 Effective Date:
Registration Date: 1969/06/25 12:00:00AM Expiry Date:

Actual Expiry Date:

Purpose: PIPELINE Area:

IOGC #:

Land Affected: PTN OF TWO 6 ACRES SHOWN ON CLSR M3622

Grantor(s): CROWN CANADA

Grantee(s): TRANS MOUNTAIN OIL PIPELINE COMPANY

Remarks: AUTHORIZING OCPC #1953-378 REG #10972



Instrument Report

Sorted by: Instrument Date

Printed on: 2016/03/15 03:48 pm UNCLASSIFIED

Region/Province: British Columbia/BRITISH COLUMBIA

Reserve: 07224 - JOEYASKA 2 Band: 695 - Lower Nicola

Easement

Reserve General

Instrument Date: 1958/08/03 Term:
Registration Number 10906 Effective Date:
Registration Date: 1969/06/25 12:00:00AM Expiry Date:

Actual Expiry Date:

Purpose: PIPELINE Area: 3.15 Acres

IOGC #:

Land Affected: CLSR M3622

Grantor(s): CROWN CANADA

Grantee(s): TRANS MOUNTAIN OIL PIPELINE COMPANY

Remarks: AUTHORIZING OCPC #1953-378 REG #10972

PIN: 902529368 <-PIPELINE EASEMENT-> CLSR M3622

Instrument Date: 1958/08/03 Term:
Registration Number 10906 Effective Date:
Registration Date: 1969/06/25 12:00:00AM Expiry Date:

Actual Expiry Date:

Purpose: PIPELINE Area: 3.15 Acres


IOGC #:

Land Affected: CLSR M3622

Grantor(s): CROWN CANADA

Grantee(s): TRANS MOUNTAIN OIL PIPELINE COMPANY

Remarks: AUTHORIZING OCPC #1953-378 REG #10972



Instrument Report

Sorted by: Instrument Date

Printed on: 2016/03/15 03:48 pm UNCLASSIFIED

Region/Province: British Columbia/BRITISH COLUMBIA

Reserve: 07225 - PIPSEUL 3 Band: 695 - Lower Nicola

Permit

Reserve General

Instrument Date: 1981/03/11 Term:

Registration Number 77268 Effective Date: 1981/03/11

Registration Date: 1981/08/28 12:00:00AM Expiry Date:

Actual Expiry Date:

Purpose: HYDRO LINE Area:

IOGC #:

Land Affected: PTN OF RESERVE SKETCH K8800-05-81 ATT'D

Grantor(s): CROWN CANADA

Grantee(s): AND POWER AUTHORITY BRITISH COLUMBIA HYDRO

BRITISH COLUMBIA TELEPHONE COMPANY

Remarks: HYDRO AND TELECOMMUNICATIONS

Easement

Reserve General

Instrument Date: 1956/03/01 Term:

Registration Number 1263-10 Effective Date: 1956/03/01

Registration Date: 1970/05/04 12:00:00AM Expiry Date:

Actual Expiry Date:

Purpose: GAS PIPELINE Area: 1.40 Acres

IOGC #:

Land Affected: PIPELINE R/W CLSR 4741

Grantor(s): CROWN CANADA

Grantee(s): WESTCOAST TRANSMISSION COMPANY LIMITED

Remarks: AUTHORIZING ORDER IN COUNCIL PC #1955-1535 & BCR ATTACHED

PIN: 902529438 <-GAS PIPELINE R/W-> CLSR 4741

Instrument Date: 1956/03/01 Term:

Registration Number 1263-10 Effective Date: 1956/03/01

Registration Date: 1970/05/04 12:00:00AM Expiry Date:

Actual Expiry Date:

Purpose: GAS PIPELINE Area: 1.40 Acres

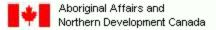
IOGC #:

Land Affected: PIPELINE R/W CLSR 4741

Grantor(s): CROWN CANADA

Grantee(s): WESTCOAST TRANSMISSION COMPANY LIMITED

Remarks: AUTHORIZING ORDER IN COUNCIL PC #1955-1535 & BCR ATTACHED



Instrument Report

Sorted by: Instrument Date

Printed on: 2016/03/15 03:48 pm UNCLASSIFIED

Region/Province: British Columbia/BRITISH COLUMBIA

Reserve: 07226 - ZOHT 4 Band: 695 - Lower Nicola

Permit

Reserve General

Instrument Date: 1961/03/29 Term:
Registration Number 123209 Effective Date:
Registration Date: 1989/03/03 9:43:00AM Expiry Date:

Actual Expiry Date:

Purpose: Area:

IOGC #: Land Affected:

Grantor(s): CROWN CANADA

Grantee(s): BRITISH COLUMBIA DEPARTMENT OF RECREATION

Remarks: REMOVAL OF GRAVEL FROM RESERVE

Reserve General

Instrument Date: 1980/07/14 Term:

Registration Number 69887 Effective Date: 1980/07/14

Registration Date: 1980/07/14 12:00:00AM Expiry Date:

Actual Expiry Date:

Purpose: COMMUNICATION Area:

IOGC #:

Land Affected: AS DESC IN SCHEDULE A WITH ANY NECESSARY EXTENSIONS


Grantor(s): CROWN CANADA

Grantee(s): BRITISH COLUMBIA TELEPHONE COMPANY

BRITISH COLUMBIA HYDRO & POWER AUTHORITY

Remarks: BCR REG #90251, 93773, 102709, 106373 AND 106763 EXTENDS AREA OF T

PERMIT



Instrument Report

Sorted by: Instrument Date

Printed on: 2016/03/15 03:48 pm UNCLASSIFIED

Region/Province: British Columbia/BRITISH COLUMBIA

Reserve: 07226 - ZOHT 4 Band: 695 - Lower Nicola

Easement

Reserve General

Instrument Date: 1955/05/04 Term:
Registration Number 10848 Effective Date:
Registration Date: 1969/06/23 12:00:00AM Expiry Date:

Actual Expiry Date:

Purpose: PIPELINE Area: 4.41 Acres

IOGC #:

Land Affected: CLSR M3616

Grantor(s): CROWN CANADA

Grantee(s): TRANS-MOUNTAIN OIL PIPE LINE COMPANY
Remarks: AUTHORIZING OCPC #1953-378 REG #10972

PIN: 902529154 <-EASEMENT-> CLSR M3616

Instrument Date: 1955/05/04 Term:
Registration Number 10848 Effective Date:
Registration Date: 1969/06/23 12:00:00AM Expiry Date:

Actual Expiry Date:

Purpose: PIPELINE Area: 4.41 Acres

IOGC #: Land Affected:

Grantor(s): CROWN CANADA

Grantee(s): TRANS MOUNTAIN OIL PIPE LINE COMPANY

Remarks: AUTHORIZING OCPC #1953-378 REG #10972

Reserve General

Instrument Date: 1958/08/03 Term:

Registration Number 10906 Effective Date: 1969/08/03

Registration Date: 1969/06/25 12:00:00AM Expiry Date:

Actual Expiry Date:

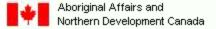
Purpose: PIPELINE Area: 4.41 Acres

IOGC #:

Land Affected: CLSR M3616

Grantor(s): CROWN CANADA

Grantee(s): TRANS MOUNTAIN OIL PIPE LINE COMPANY
Remarks: AUTHORIZING OCPC #1953-378 REG #10972



Instrument Report

Sorted by: Instrument Date

Printed on: 2016/03/15 03:48 pm UNCLASSIFIED

Region/Province: British Columbia/BRITISH COLUMBIA

Reserve: 07226 - ZOHT 4 Band: 695 - Lower Nicola

Easement

PIN: 902529154 <-EASEMENT-> CLSR M3616

Instrument Date: 1958/08/03 Term:
Registration Number 10906 Effective Date:
Registration Date: 1969/06/25 12:00:00AM Expiry Date:


Actual Expiry Date:

Purpose: PIPELINE Area:

IOGC #: Land Affected:

Grantor(s): CROWN CANADA

Grantee(s): TRANS MOUNTAIN OIL PIPE LINE COMPANY
Remarks: AUTHORIZING OCPC #1953-378 REG #10972



Instrument Report

Sorted by: Instrument Date

Printed on: 2016/03/15 03:48 pm UNCLASSIFIED

Region/Province: British Columbia/BRITISH COLUMBIA

Reserve: 07227 - ZOHT 5 Band: 695 - Lower Nicola

Easement

PIN: 900023325 18 ACRES AS DESCRIBED SKETCH ATT'D NOPLAN

Instrument Date: 1955/05/04 Term:
Registration Number 10848 Effective Date:
Registration Date: 1969/06/23 12:00:00AM Expiry Date:

Actual Expiry Date:

Purpose: PIPELINE Area: 3.48 Acres

IOGC #:

Land Affected: 18 ACRES SHOWN ON SKETCH ATT'D (CLSR M3620)

Grantor(s): CROWN CANADA

Grantee(s): TRANS MOUNTAIN OIL PIPE LINE COMPANY
Remarks: AUTHORIZING OCPC #1953-378 REG #10972

Reserve General

PIN:

Instrument Date: 1955/05/04 Term:
Registration Number 10848 Effective Date:
Registration Date: 1969/06/23 12:00:00AM Expiry Date:

Actual Expiry Date:

Purpose: PIPELINE Area: 3.48 Acres

IOGC #:

Land Affected: CLSR M3620

Grantor(s): CROWN CANADA

Grantee(s): TRANS-MOUNTAIN OIL PIPE LINE COMPANY
Remarks: AUTHORIZING OCPC #1953-378 REG #10972

902529439 <-OIL PIPELINE-> CLSR M3620

Instrument Date: 1955/05/04 Term:
Registration Number 10848 Effective Date:
Registration Date: 1969/06/23 12:00:00AM Expiry Date:

Actual Expiry Date:


Purpose: PIPELINE Area: 3.48 Acres

IOGC #:

Land Affected: CLSR M3620

Grantor(s): CROWN CANADA

Grantee(s): TRANS-MOUNTAIN OIL PIPE LINE COMPANY
Remarks: AUTHORIZING OCPC #1953-378 REG #10972



Instrument Report

Sorted by: Instrument Date

Printed on: 2016/03/15 03:48 pm UNCLASSIFIED

Region/Province: British Columbia/BRITISH COLUMBIA

Reserve: 07227 - ZOHT 5 Band: 695 - Lower Nicola

Easement

PIN: 900023325 18 ACRES AS DESCRIBED SKETCH ATT'D NOPLAN

Instrument Date: 1958/08/03 Term:

Registration Number 10906 Effective Date: 1958/08/03

Registration Date: 1969/06/25 12:00:00AM Expiry Date:

Actual Expiry Date:

Purpose: PIPELINE Area:

IOGC #:

Land Affected: 18 ACRES SHOWN ON SKETCH ATT'D (CLSR M3620)

Grantor(s): CROWN CANADA

Grantee(s): TRANS MOUNTAIN OIL PIPE LINE COMPANY

Remarks: AUTHORIZING OCPC #1953-378 REG #10972

Reserve General

Instrument Date: 1958/08/03 Term:
Registration Number 10906 Effective Date:
Registration Date: 1969/06/25 12:00:00AM Expiry Date:

Actual Expiry Date:

Purpose: PIPELINE Area: 3.48 Acres

IOGC #:

Land Affected: CLSR M3620

Grantor(s): CROWN CANADA

Grantee(s): TRANS MOUNTAIN OIL PIPE LINE COMPANY

Remarks: AUTHORIZING OCPC #1953-378 REG #10972

PIN: 902529439 <-OIL PIPELINE-> CLSR M3620

Instrument Date: 1958/08/03 Term:
Registration Number 10906 Effective Date:
Registration Date: 1969/06/25 12:00:00AM Expiry Date:

Actual Expiry Date:

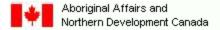
Purpose: PIPELINE Area: 3.48 Acres

IOGC #:

Land Affected: CLSR M3620

Grantor(s): CROWN CANADA

Grantee(s): TRANS MOUNTAIN OIL PIPE LINE COMPANY
Remarks: AUTHORIZING OCPC #1953-378 REG #10972



Instrument Report

Sorted by: Instrument Date

Printed on: 2016/03/15 03:48 pm UNCLASSIFIED

Region/Province: British Columbia/BRITISH COLUMBIA

Reserve: 07230 - SPEOUS 8 Band: 695 - Lower Nicola

Permit

Reserve General

Instrument Date: 1984/05/02 Term:

Registration Number 274047 Effective Date: 1984/05/02

Registration Date: 1999/09/16 4:18:24PM Expiry Date:

Actual Expiry Date:

Purpose: Area:

IOGC #:

Land Affected: AS SHOWN OUTLINED IN RED ON SCHEDULE A ATTACHED

Grantor(s): CROWN CANADA

Grantee(s): BRITISH COLUMBIA TELEPHONE COMPANY

BRITISH COLUMBIA HYDRO AND POWER AUTHORITY

Remarks: FOR THE PURPOSE OF TRANSMISSION AND DISTRIBUTION OF ELECTRIC

ENERGY AND TELECOMMUNICATIONS FOR SUCH PERIOD OF TIME AS THE

WORKS ARE REQUIRED FOR SAID PURPOSES

--- END OF REPORT ---

Count of Instrument Type:

	Total
Easement - 013	4
Permit - 018	13